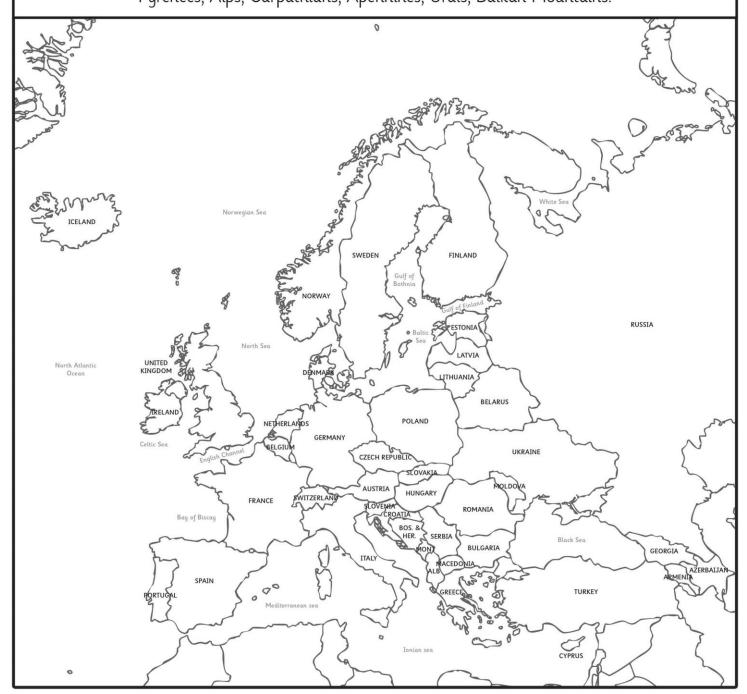
*

Locating Mountains

I can locate key mountain ranges of the world.



Use a map/atlas to label the following mountain ranges in Europe: Pyrenees, Alps, Carpathians, Apennines, Urals, Balkan Mountains.





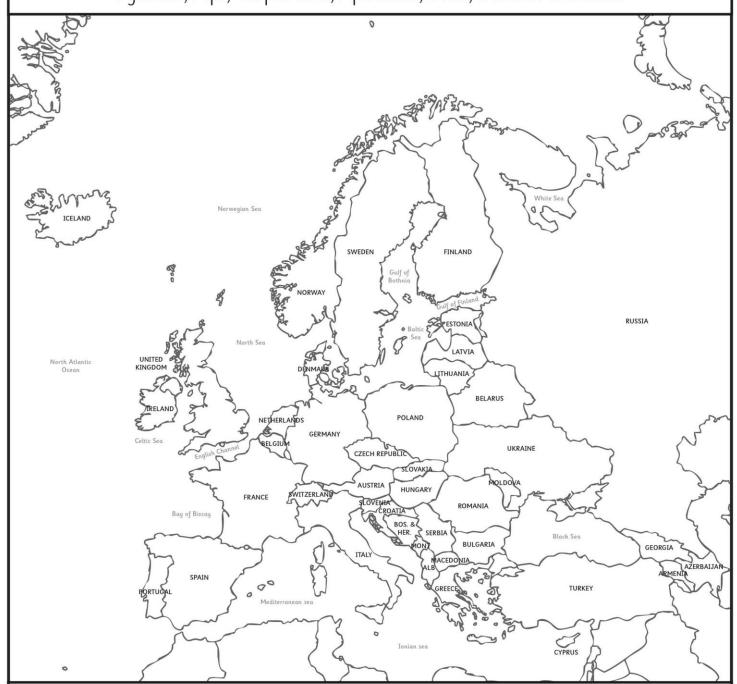


Locating Mountains

I can locate key mountain ranges of the world.



Use a map/atlas to label the following mountain ranges in Europe: Pyrenees, Alps, Carpathians, Apennines, Urals, Balkan Mountains.



Extension Task:

Research where the highest peaks within Europe are located and label them on your map.



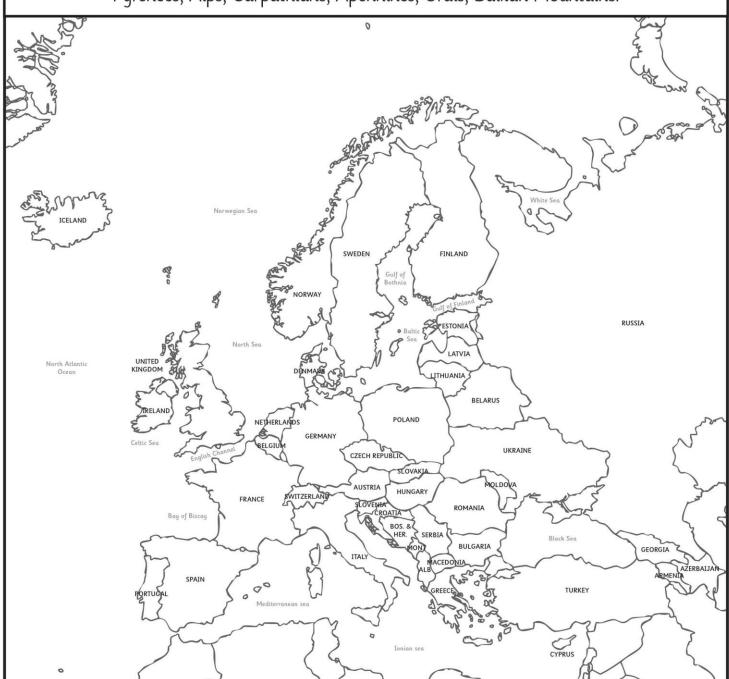


Locating Mountains

I can locate key mountain ranges of the world.



Use a map/atlas to label the following mountain ranges in Europe: Pyrenees, Alps, Carpathians, Apennines, Urals, Balkan Mountains.



Extension Task:

Research where the highest peaks within Europe are located and label them on your map.





1. What colour are the mountains on your map?

2.	How	are t	he	highest	individual	mountains	shown	on	your	map?
----	-----	-------	----	---------	------------	-----------	-------	----	------	------

3. Write a list of the highest five mountains from highest to lowest.

4. Fill in the table below using a map to get the information.

Mountain Area	Continent	Mountain Name	Height	
Andes Mountain		Anconcagua		
	North America		4399	
		Mt. Everest		
Pyrenees		Pic De Aneto		
Alps			4807	
Great Dividing Range	Australasia		2209	
		Mt. Elbrus		
Ethiopian Highlands			4307	

